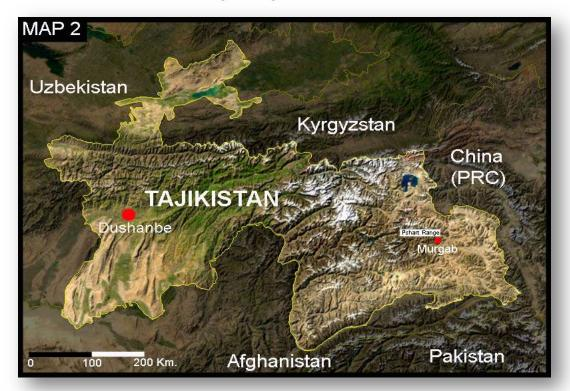
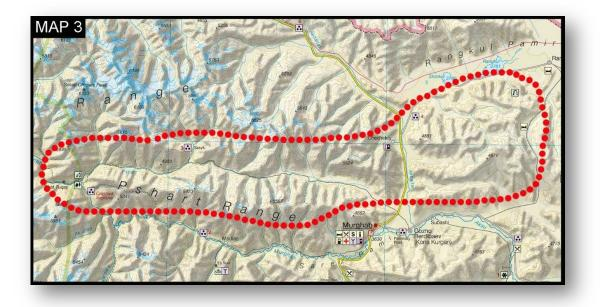
1. Study area (Locations)



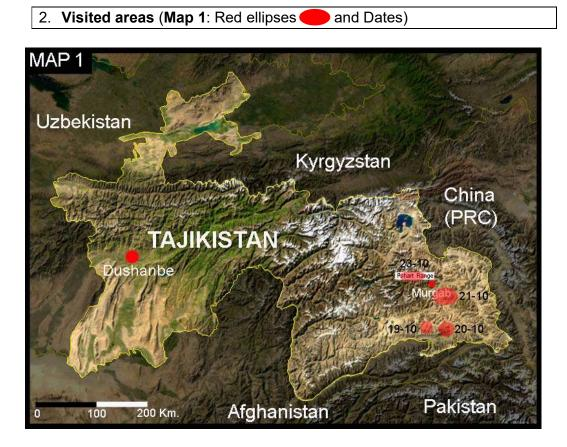
Map 1. Central Asia political map (Tajikistan overview).Map 2. Tajikistan topography, including Pshart Range (white box), and neighboring countries.





Map 3. Pshart Range hunting concession (future nature reserve)
Map 4. Google Earth Pshart Range + Rung Kul area approximately 1.245 km<sup>2</sup>





#### 3. Animal Counts details (maps/photos)

Marco Polo sheep (*Ovis ammon polii*) Siberian Ibex (*Capra sibirica sakeen*)

#### Day 1

# <u>Date:</u> 19-10

<u>Area:</u> Murgab Co. Hunting concession (around Jarty Gumbez camp) Point (P)1-7 Marco Polo (MP) sheep



# Day 2

<u>Date:</u> 20-10 <u>Area:</u> Murgab Co. Hunting concession (Jarty Gumbez Camp)



P1-Around 550 MP sheep P2-Between 65-70 MP sheep P3-2 MP rams (Class II-III)



Aprox. 60 animals



Aprox. 170 animals



Mixed group Fem Juv



Rams Class 2-3 and Fem

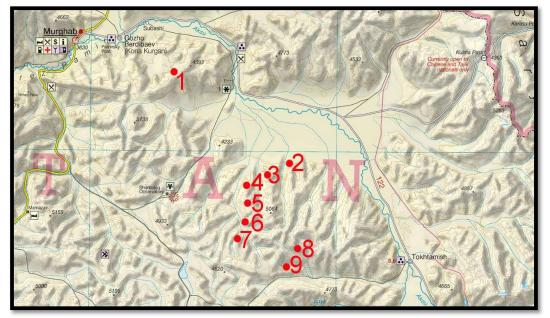


Rams Class 2-3 b




Rams Class 2-3

Day 3 <u>Date:</u> 21-10 <u>Area:</u> Ak Bura mountains (Around Murgab town)



P1-8 lbex



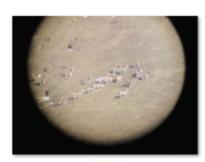
#### P2-6 MP sheep P3-9 MP sheep 4 lbex





18.40 1000

P4-11 MP sheep P5-15 MP sheep P6-Around 50 MP sheep P7-13 MP sheep P8-25 MP sheep P9-Around 35 MP sheep



IMG\_1607





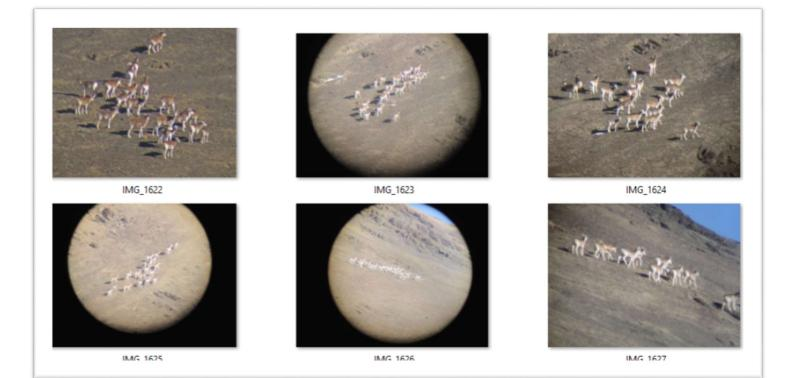
IMG\_1610





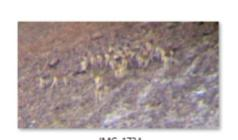
IMG\_1611





## Day 4

Date: 23-10 Area: Pshart Valley P1-Around 94 MP sheep 4300 m.



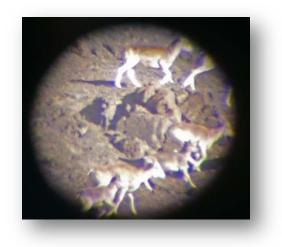
IMG\_1734



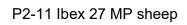
IMG\_1735



IMG\_1737









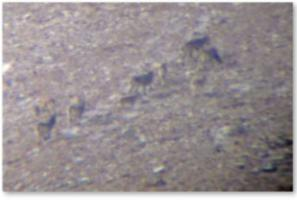
IMG\_1738



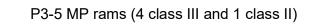
IMG 1740

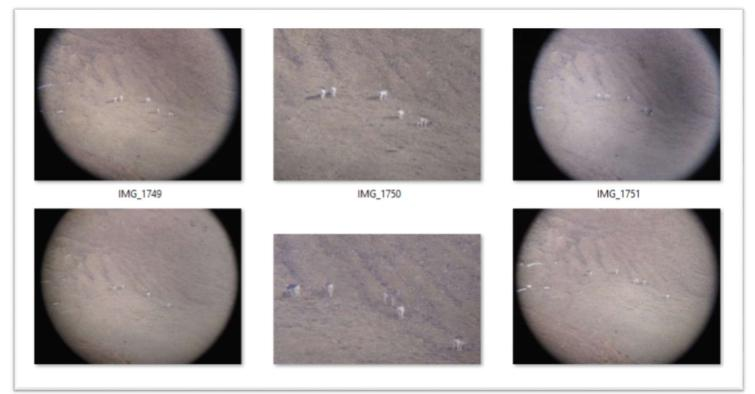


IMG\_1739



IMG 1741



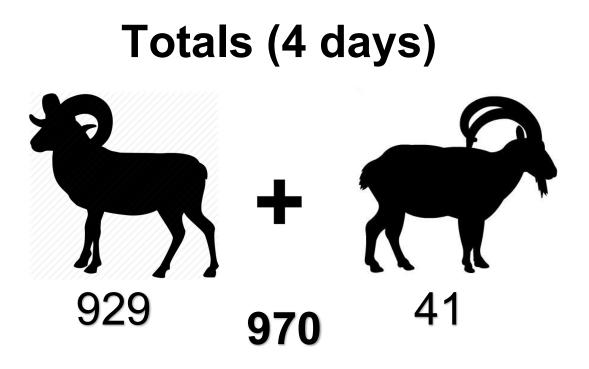


P4-18 lbex around 4450 m.

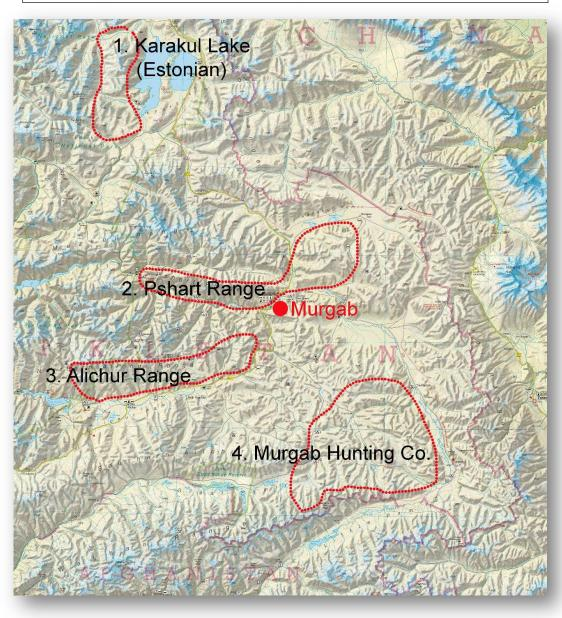


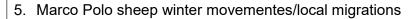
P5-10 MP rams (Class IV and **at least 2 class V-Trophy**) at 4.000 m.

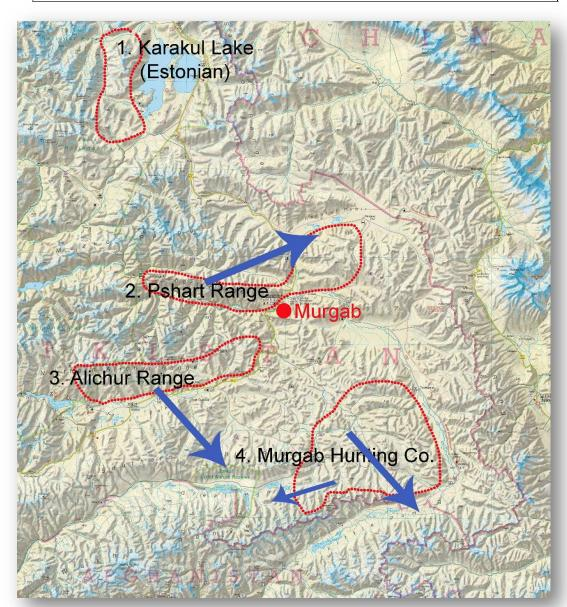




## 4. Hunting areas/concessions at study area







**Report prepared by:** Daler Kaziev (B. Sc. Anthropology) Murgab, GBAO, Tayikistan Toby Wheeler (B. Sc. Geology), Bishkek, Kyrgyzstan Gustavo Sanchez Romero (B. Sc. Biology) Bishkek, Kyrgyzstan